

Track Chart Neodesha Subdivision

2021-2023 Playbook Sherwin, KS to Fredonia, KS MP 343.3– MP 414.0

CRISI 20/21 Moline Subdivision Rehabilitation:

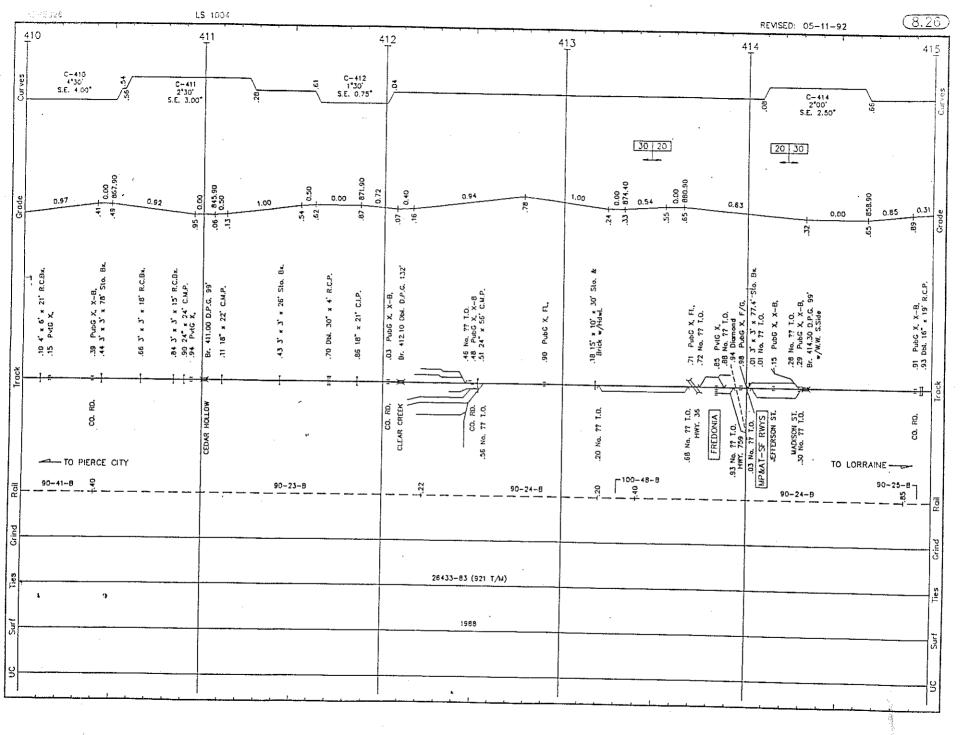
- Tie Installation: —

- Ballast Installation:

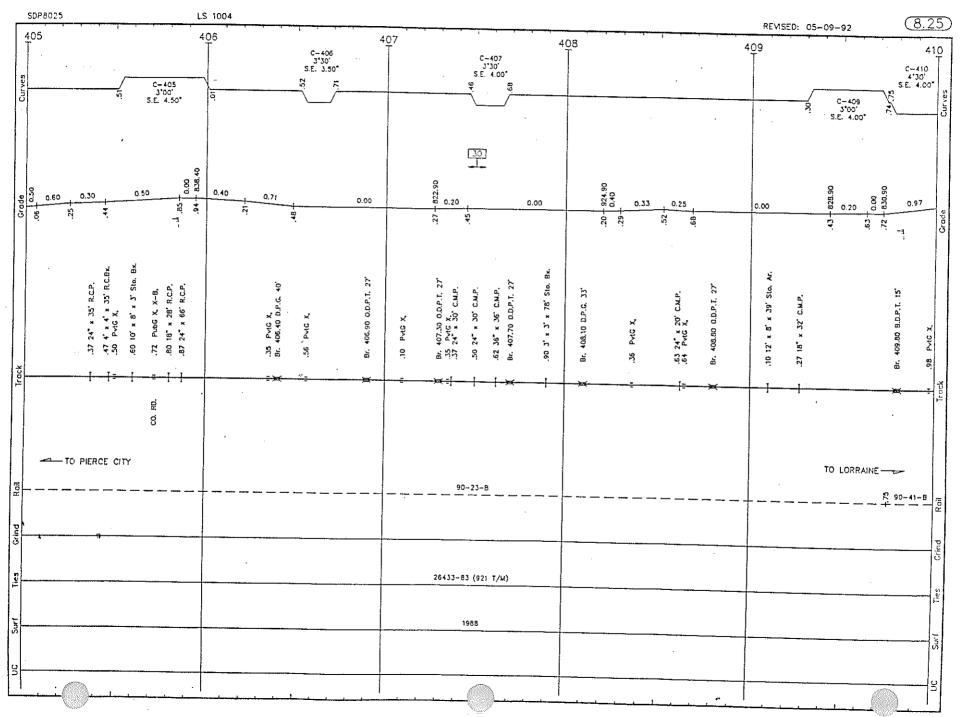
- Surfacing: -----

- Bridge Rehabs: ----

Revision Date: October 29, 2020



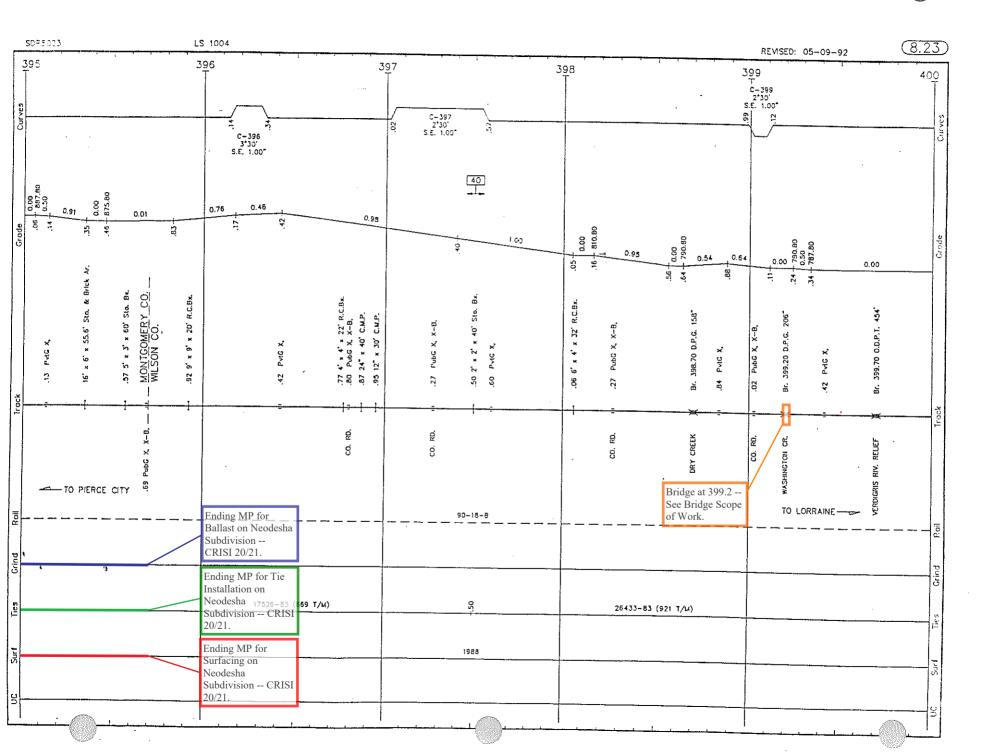
•



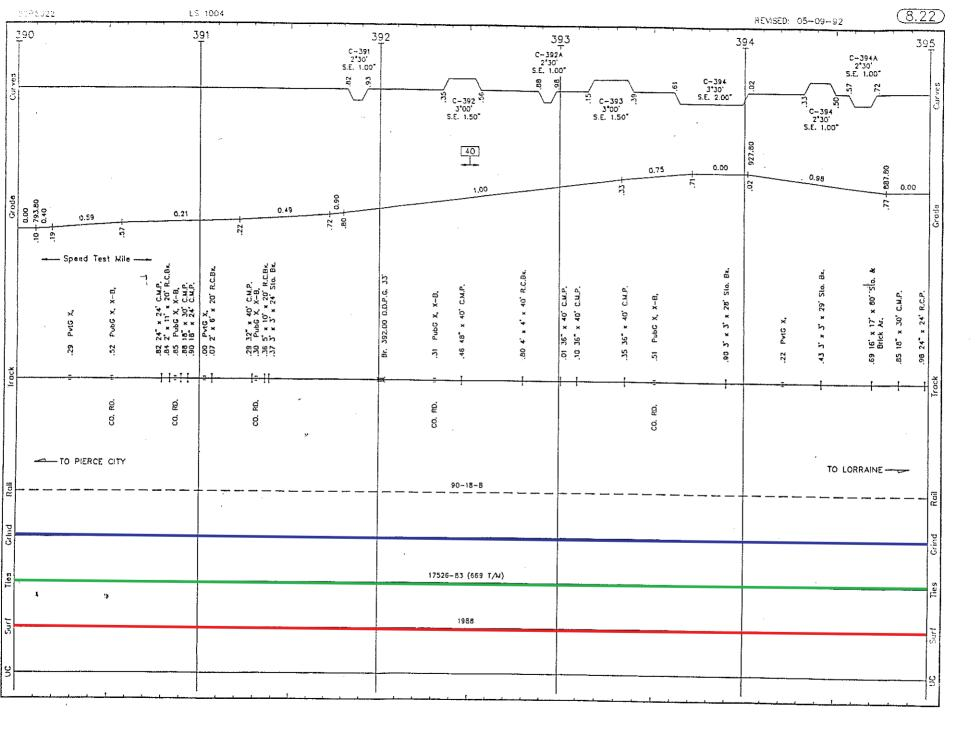
SDP5024	LS 1004		REMSED: 05-09-92	8.24
400 sea	401 C-401 S.E 3'00' 2' S.E. 1.00' C-400 2'00'	402 403 403 403 403 403 100' S.E. 0.75 5 7 7 7 7 7 7 7 7 7 7 7 7 7	404	405 405
	40 	40 30 40 30 40 30 40 30 60 60 60 60 60 60 60 60 60 6	Speed Test Mir 0.43 0.43 0.00 표 원 국 명	e e e e e e e f.ode 0.10
.03 PubC X. X-B,	Br, 400.50 [P.C.]. & D.P.C. 296 .87 PubG X, X-B, .15 No. 77 LO. .21 PubG X, X-B,		.19 18" x 22" R.C.P. .20 Pvig X, .37 18" x 16" C.M.P. .46 3J' x 3" x 23" R.C.B.	.73 3–3' × 3' × 24' R.C.B 95 PubG X, X-B. 16. 405.00 0.0.P.1. 55' 0
2 2 2 3 3 3 10 f		THE CONSTRAINT OF CONSTRAINT O		50. ñ0. 1rock
Crind Roil	90-18-8	e [90-24 90-23-8		
	э	25433-83 (921 T/H)		Grind Grind
NC Surr		1988		
	 			, jõ

() (

.

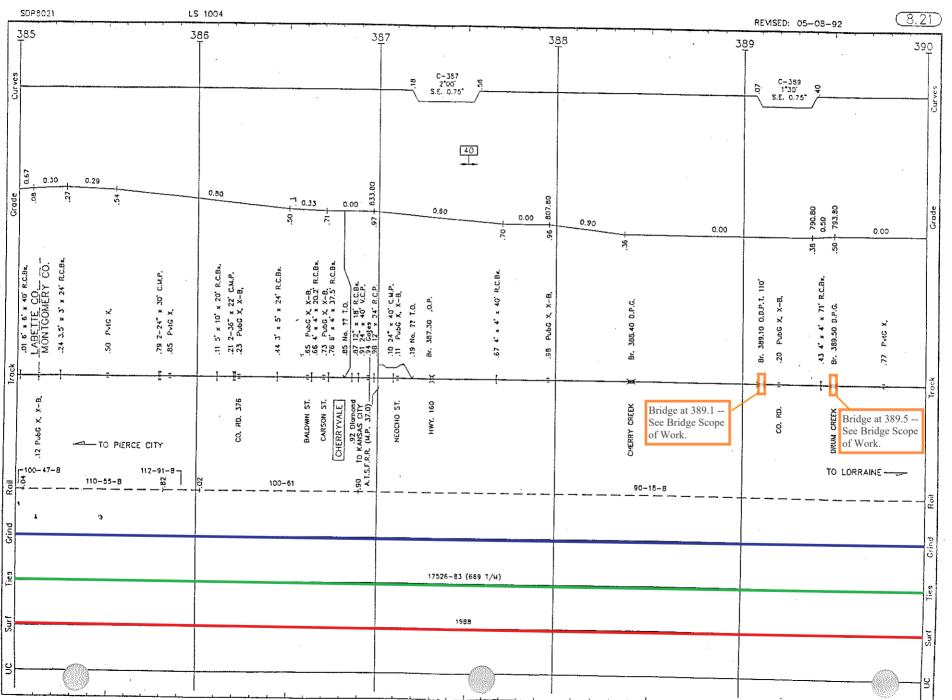


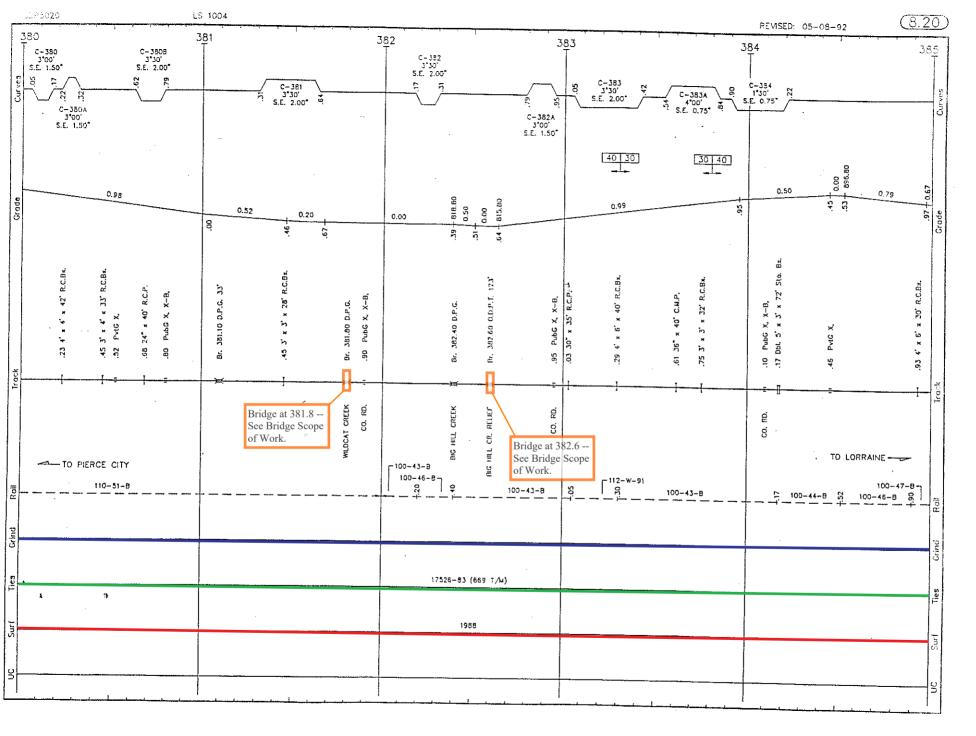
~



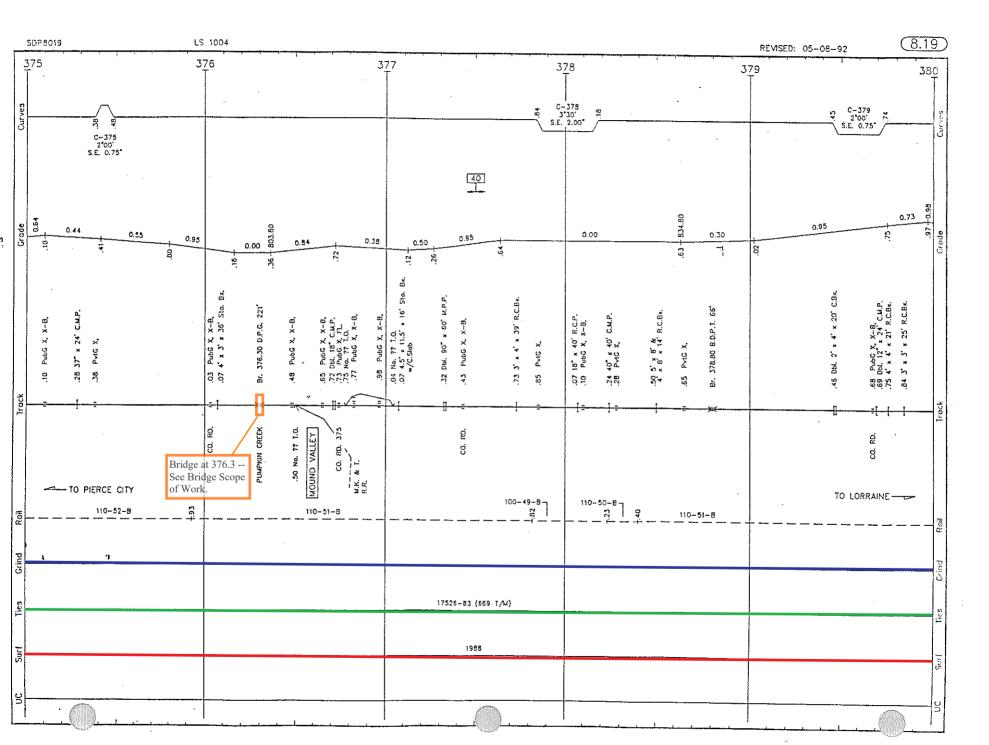
· · · ·







); .



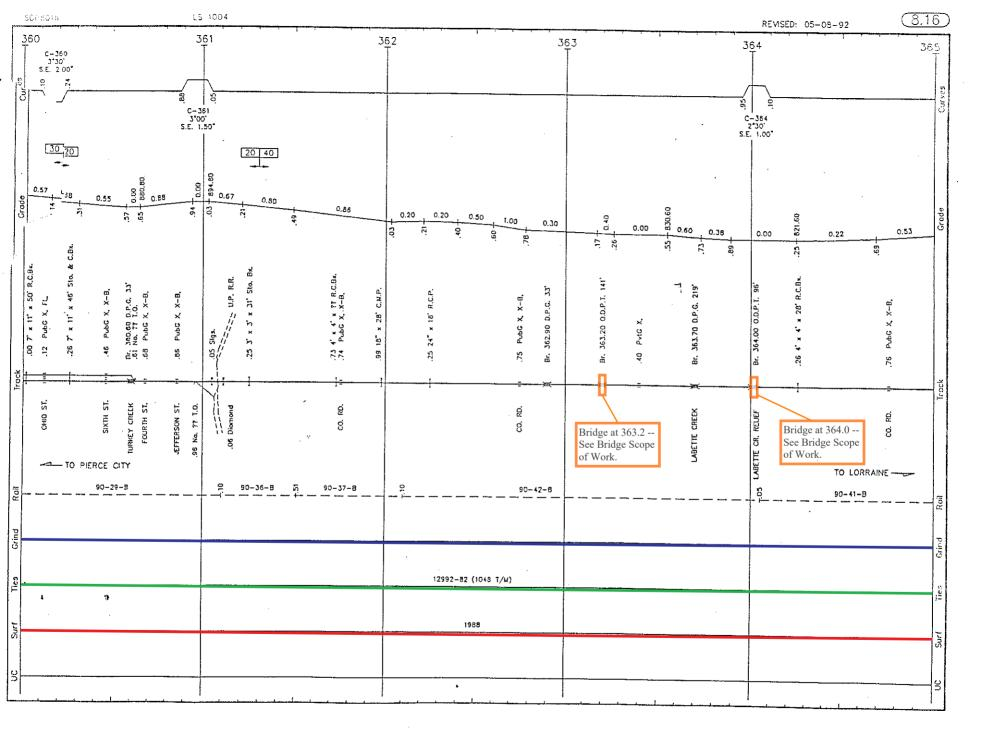
370	371	1	3 <u>7</u> 2	3 <u>7</u> 3		······································	8.1
	Ť			T		374	31
40 30	30 4	40			•		
<u>سوماليوند</u>	=10 ⁻ 0-	-					
0.87 0.17	0.73	0.55 0.53	0.00 88 0.83 0.				
μ. 	. <i>در</i> . دو.	8	6 13 10 10 10 10 10 10 10 10 10 10 10 10 10	67 0.10 1.00	0.50 0.00 0.95		
	2),54
J	w/Makway			_	J	. 29 . 47 - . 66	
3 % * 2 * 7? R.C.B., 2 PubG % X-B. 2 PubG % X-B. 5 PubG % X-B. 6 N 7 10. 0 PubG % X-B. 6 3 * 3 * 40 Sto B.		Ц.	io	.47 12' × 6' × 20' R.C.Slab 05 Pub6 × Y8.	x 21' C.H.P. 4' x 24' C.B.K x 8.5' x 14' R.C.B.K 0 i.B.S. 50'	8.7.8 2.7.8	
× × 0, × × 0, × × 0, × × 0, × × 0, × × 0,	.55 PubG X, X-B. .82 PubG X, F/G. .75 PubG X, X-B, Br. 370.90 0.0.F.T, 30' .03 PubG X, X-B.		.72 PVIC X,	12' × 6' × 20' F PubC X, X-8	x 21 C.U.P. 4. x 24. C.B. x 8.5 x 14. R x 8.5 x 14. R	х-в, с.м.Р. 20° к.с	
Fubc 7 Pubc 7 Pubc 77 Pubc 77	PubG X, PubG X, PubG X, 70.90 D.C	Ух 3'х 2+' Ух 3'х 2+'	.72 PvIC X, Br. 372.00 D 04 Pubc X, .25 PvIC X,	- 9 - 2 - 2 - 2 - 2 - 2 - 2 - 2 - 2 - 2 - 2	• * ia	PubG X, X-B. 16 x, 40 C.N.	
6 8334€ €	55 25 25 25 25 25	.15 3	Br. 3	20 55 F	.09 36" × '* × '20 4' × '20 4'5' × '30 4.5' Br30 3.1.9	.08 PubG X, X-B. .40 36 x 40 C.M.P. .314.85 5' x 10' x 20' R.C.B.	
<u>=</u>				ł			
1 21,	21 21 22 22	36	ä	ģ	×		
WABASH ST.	WELLS ST. HOUSTON ST. LINCOLN ST. MALTER ST.	них, ж .А 96	DEER CREEK	CO. RD.	Bridge at 373.9 See Bridge Scope	CO. RD.	
TO PIERCE C	4	MH	ă		See Bridge Scope of Work.	TO LORRAINE	
TO TIENCE O				110-59-8	or work.	· · · · · · · · · · · · · · · · · · ·	7
							_!
			1752	5-83 (669 T/W)			
4 9							_
				1988			
		,				3	

)

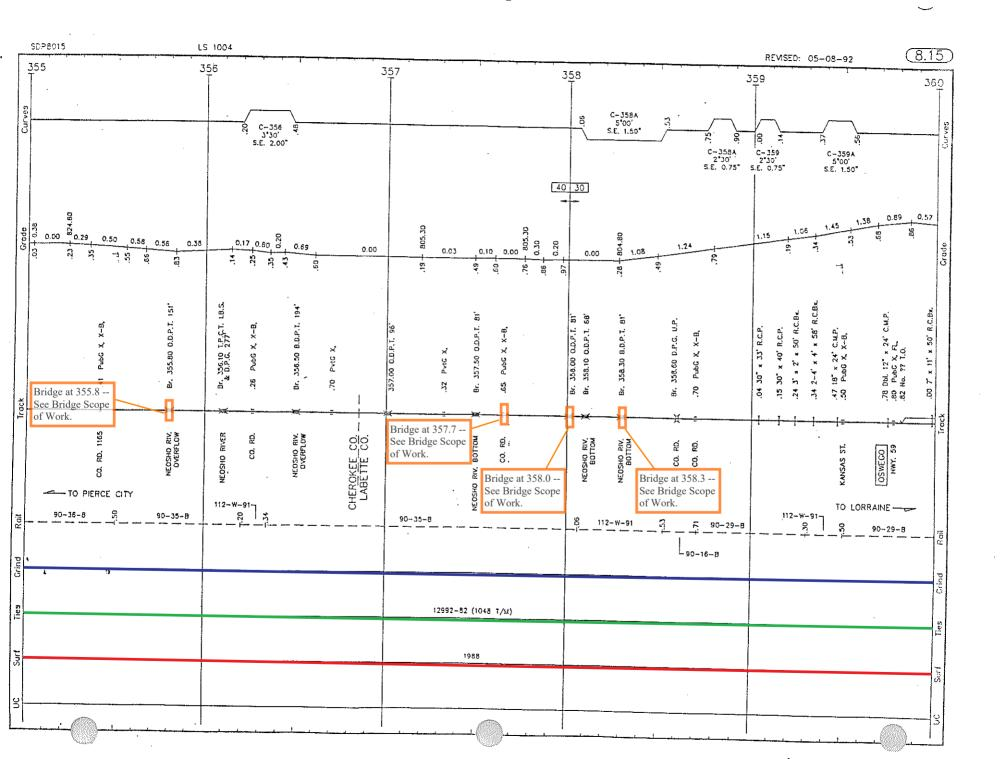
 \bigcirc

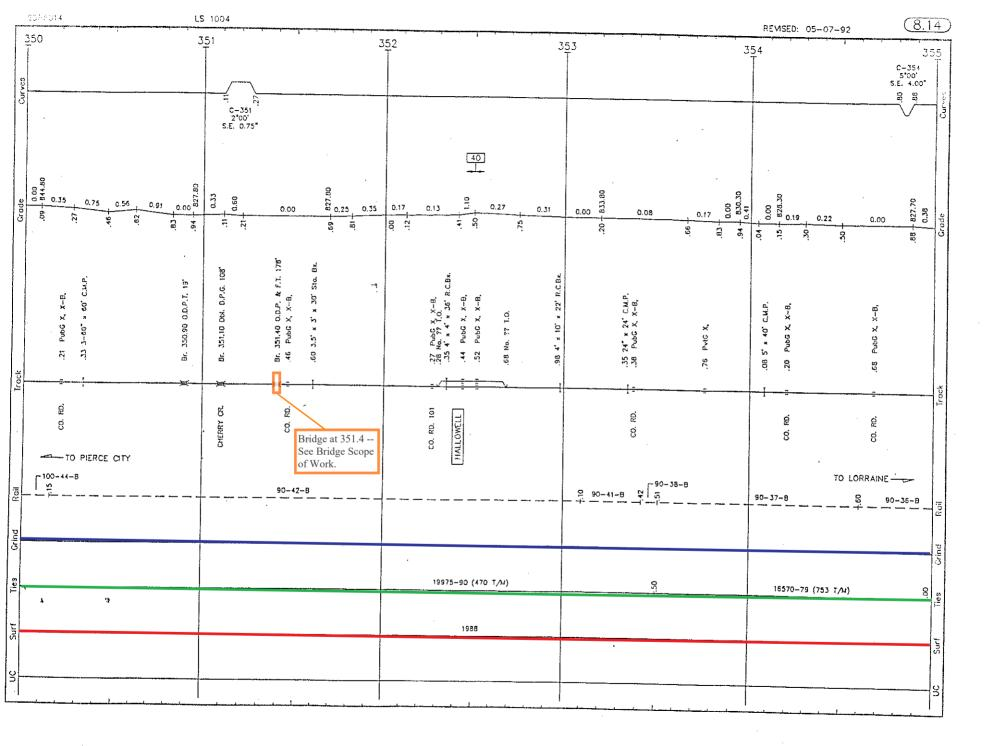
~ 1

SDP8017	LS 1004							REVISED:	05-08-92	(8.17
365 365 3'00' S.E. 1.50'	366		367		36	58	- -	369		370
C: 0.20	0.80	<u>০.15</u> ম্		40 	<u>0.55</u> දි	0.32		00. 21 - 895.80	0.87 0 + 0.00 0 + 0.00 0 + 0.00 0 + 0.00	0.87
CO. RD. 2091	CO. RO. 372 - 76 30° = 32° R.C.P. 200 = 200 × 24° C.P. 11 = 201 24 × 24° C.M.P. 11 = 201 Prid X, C.M.P.	40 Dbl. 20° x 42° C.M.P. w/Hdwl. .45 Pvic X. 64 2' x 3' x 20' R.C.B.c.	11	со. RD. 	CO. RD. 11 .91 PubG X, X-B,		.62 6' x 4' x 20' R.C.B.x. .78 3' x 3' x 27' R.C.B.x.	CO. RD. 1-1 .96 PubG X, X-B,	 Е. FORK DEER CR. Д Вг. 369.50 D.P.G. 65' & 2-33'	Со. RD. 37198 РubC X, X-B.
90-41-9			<u></u>		90-45-B			110-59-B	نی TO LORRAI	νε
		12992—82 (1048 T/4)		01		17525-83 (66)	9 7/11)			
				1988						
<u>_</u>			İ				• •			

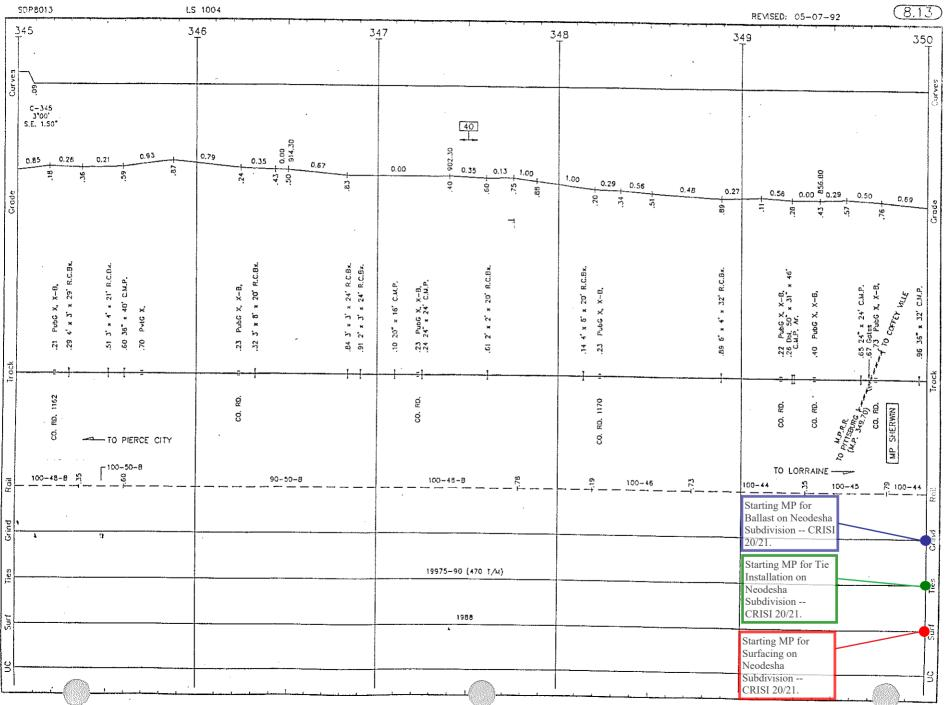


ð. .





` ()



340	341 T		342	3	43 T	REMSED: 05- 344 T	3
		C-34 2'30 S.E. 1,0	2 xx ⁻	20 20 C-342A 4*30 S.E. 3.00*		S.E. 1.00*	
	0.75 0.67 1.00	1.00 0.94 0.36 1.14 5 5 5 5	28 81.1 37 0.37 0.00	0.53 0.53 0.72 0.53 0.53 0.72	0.42 0.42 0.55 0.000 0.000 10 10 10 10 10 10 10 10 10 10 10 10		<u>,33 1,00 0.45 0 4</u>
1. .12 РubС X, X-B, 			Ж Ви. 342.30 0.D.F.T. 42 Ви. 342.40 8.0.F.T. 56	77 4' x 4'' x 40' R.C.B.		ab Pube X + 40 C.M.P. ab Pube X - C.M.P. ab Pube X X - C.M.P. - 39 Pube X X - Ge' R.C.B., - 99 Dbl. 3' x 3' 66' R.C.B., 20 No. 77 1.0. 21 Pube X X - B. - 22 No. 77 1.0.	.64 42" × 40" C.M.P. .80 No. 77 T.O. .00 344.60 0.D.P.T. 28"
g g To pierce city	CO. RO.	ନ୍ମ ପ୍ର 112-67-8			MKT COLUMBUS MKT COLUMBUS HWY, 969 10 AFTON 10 AFTON 10 Start 100 Start 100 Start 100 Start 100 MHAA ST.	H H H H H H H H H H H H H H H H H H H	TO LORRAINE
1 ;;				(470 T/M)			
			19	56			

 \bigcirc

0)